POLLINATOR GARDENS U.S. ARMY CORPS OF ENGINEERS TOWNSHEND LAKE TOWNSHEND, VT INFORMATIONAL MAP 1 JUL 2017



POLLINATOR GARDENS U.S. ARMY CORPS OF ENGINEERS TOWNSHEND LAKE TOWNSHEND, VT INFORMATIONAL MAP 2 JUL 2017



POLLINATOR GARDENS U.S. ARMY CORPS OF ENGINEERS TOWNSHEND LAKE TOWNSHEND, VT FIGURE 1 JUL 2017



Figure 1: Approximate location of Site A as viewed from Dam Road.

POLLINATOR GARDENS
U.S. ARMY CORPS OF ENGINEERS
TOWNSHEND LAKE
TOWNSHEND, VT
FIGURE 2
JUL 2017




Figure 2: Approximate location of Site B as viewed from the fish trap road..

POLLINATOR GARDENS U.S. ARMY CORPS OF ENGINEERS TOWNSHEND LAKE TOWNSHEND, VT FIGURE 3 JUL 2017



Figure 3: Approximate location of Site B as viewed from the top of Townshend Dam.

POLLINATOR GARDENS U.S. ARMY CORPS OF ENGINEERS TOWNSHEND LAKE TOWNSHEND, VT FIGURE 4 JUL 2017



Figure 4: Approximate location of walkways at Townshend Lake Nature Area.

POLLINATOR GARDENS U.S. ARMY CORPS OF ENGINEERS TOWNSHEND LAKE TOWNSHEND, VT FIGURE 5 JUL 2017




Figure 5: Approximate location of walkways and benches at Townshend Lake Nature Area as viewed from the meadow looking towards the parking area to the southeast.

POLLINATOR GARDENS U.S. ARMY CORPS OF ENGINEERS TOWNSHEND LAKE TOWNSHEND, VT FIGURE 6 JUL 2017



Figure 6: Approximate location of walkway entrances at Townshend Lake Nature Area looking northwest from the parking area.

POLLINATOR GARDENS U.S. ARMY CORPS OF ENGINEERS TOWNSHEND LAKE TOWNSHEND, VT FIGURE 7 JUL 2017

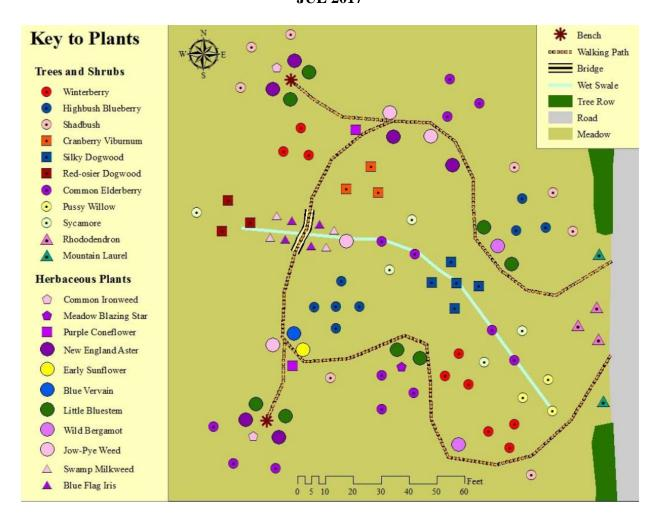


Figure 7: Layout of plants, shrubs, and herbaceous plants at Site C.

POLLINATOR GARDENS
U.S. ARMY CORPS OF ENGINEERS
TOWNSHEND LAKE
TOWNSHEND, VT
FIGURE 8
JUL 2017

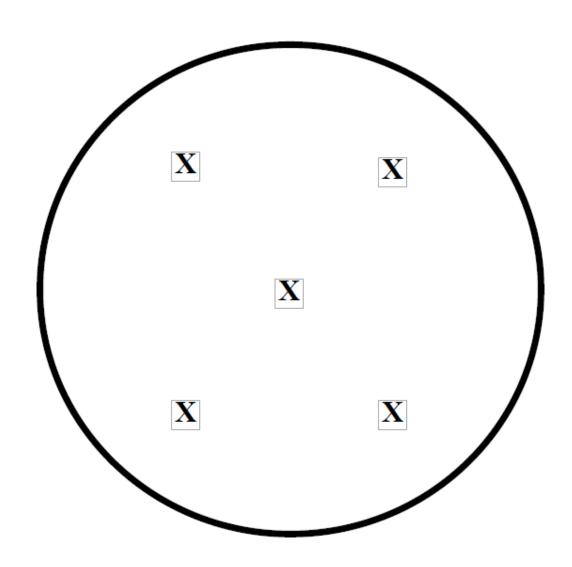


Figure 8: Patch arrangement for herbaceous plants spaced at 2 feet apart and the edge of the mulched area extending one foot from the plants at each corner forming a circular bed.