US ARMY CORPS OF ENGINEERS New England District

NEW HAVEN HARBOR DEEP DRAFT NAVIGATION IMPROVEMENT PROJECT


Project Studies

Todd Randall

Marine Ecologist

Environmental Resources Section

January 2018





STUDIES

- Sediment Sampling
- Biological Sampling (benthic community analysis)
- Hydroacoustic Surveys (side scan sonar, bathymetry)
 - Remotely Operated Vehicle (ROV) Survey



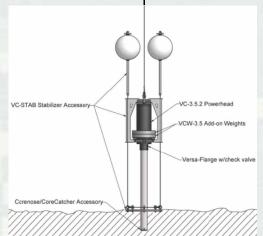
SEDIMENT SAMPLING

Contractors: AECOM & Ocean Surveys, Inc.

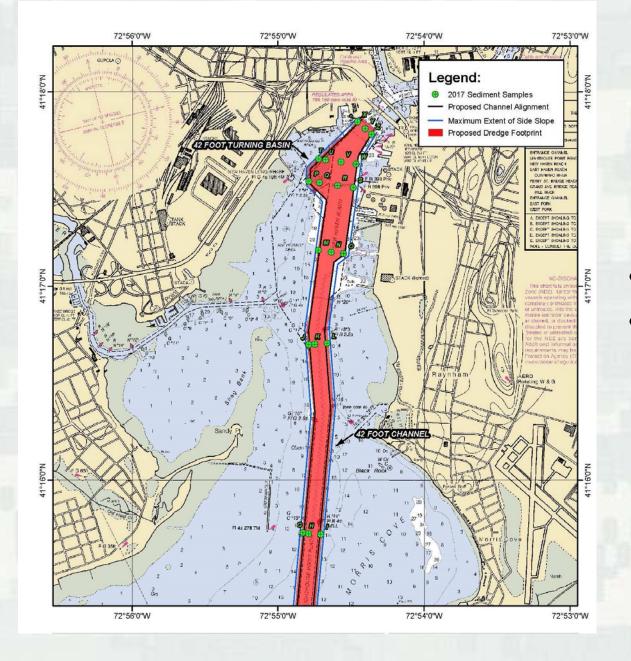
Vibracore sampling to deepest project depth alternative (-42 feet MLLW + -2 feet)



R/V Candu - OSI

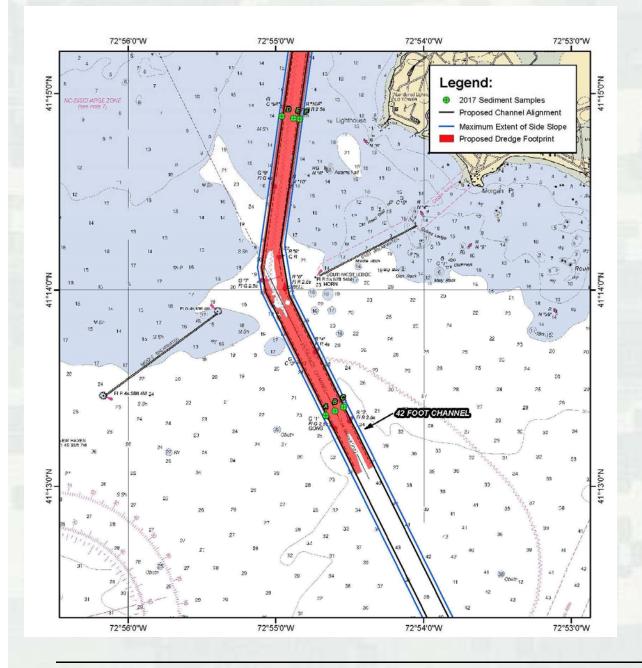






- 6 transects
- 17 Stations





Outer Harbor


- 2 transects
- 6 stations





medium sand with trace silt


2.2' - 6.2' - Tan fine/ medium





Core Log from Station A - material type = all fine sand







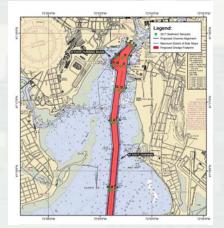


Core Log from Station I - material type = silt and clay









Core Log from Station X – material type = silt and clay from sediment-water interface to 5.2 '/ silty sand below



Quantities of Dredged Material by Sediment Type

Channel Design Depth	-37'	-38'	-39'	-40'	-42'
Rock	7,000	16,000	24,000	33,000	49,000
Sand (fine sand with silt)	121,000	170,000	245,000	351,000	475,000
Fines (Silt/Clay)	1,984,000	2,591,000	3,355,000	3,885,000	5,245,000
TOTALS	2,112,000	2,777,000	3,624,000	4,269,000	5,769,000



Sediment Chemistry

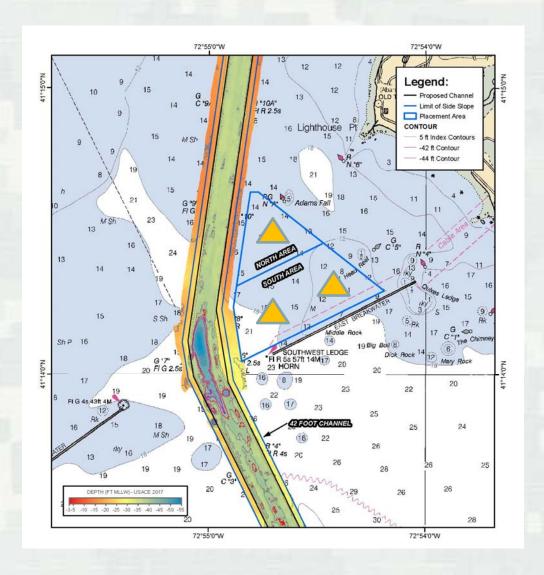
- Chemical Concentrations of Contaminants of Concern for each core
- Biological Testing of Each Transect
 - Whole Sediment Testing
 - Suspended Sediment Testing
 - Bioaccumulation Testing

Preliminary testing results received in December 2017 and are currently under review.

Suitability modelling is ongoing.



Sediments at the Potential Shellfish Area



3 locations within area



Surficial material = Fines (silt/clay)



Benthic Community Analysis

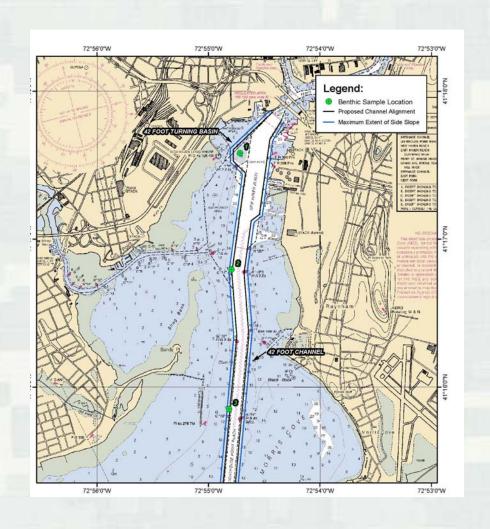


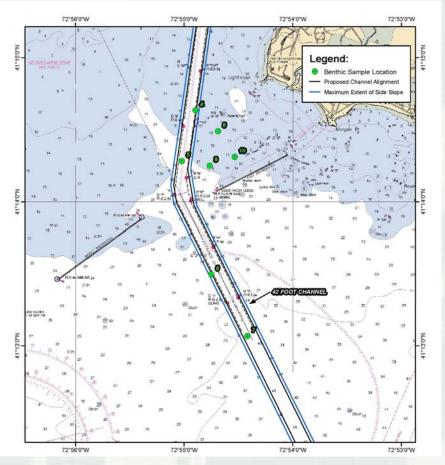






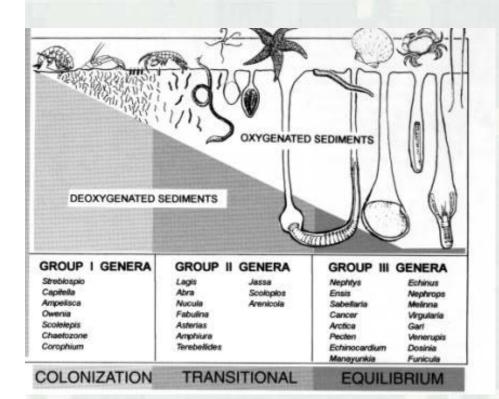
Results of Benthic Community Analysis







Results of Benthic Community Analysis




Reach	Group	Dominants
Inner	Group I	Spionid polychaetes Oligochaetes Ampeliscid Amphipods
Mid	Group II	Spionid polychaetes Ampeliscid Amphipods <i>Mulinia</i> sp. <i>Tellina</i> sp.
Outer	Group II	Spionid polychaetes Nephtys sp.
Shellfish Area	Group II	Ampeliscid Amphipods Spionid polychaetes <i>Mulinia</i> sp.



Hydroacoustic Surveys:

EQUIPMENT:

- R/V Nomad
- Hemisphere VS330 position and heading system receiving RTK corrections via CTDOT/UCONN CORS network.
- Teledyne DMS-10 dynamic motion sensor providing heave, pitch, and roll corrections
- Edgetech 6205 Multi Phase Echo Sounder providing co-registered dual frequency side scan (200/400kHz) and bathymetry (200kHz) with full nadir coverage.
- **Hypack** hydrographic software used for navigation, real time data visualization, and recording.





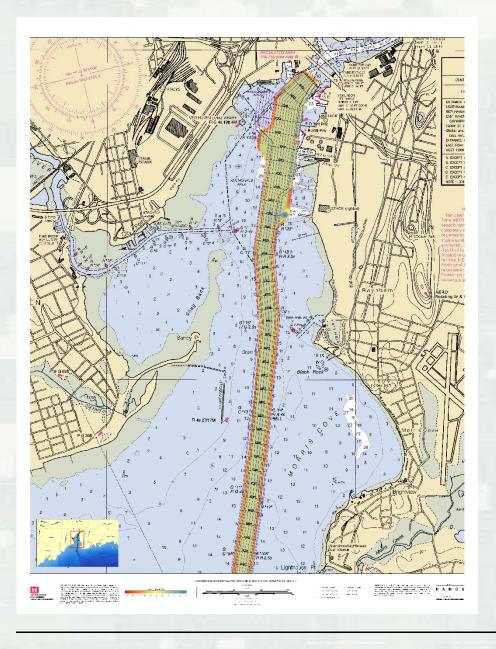
ROV Survey:

EQUIPMENT:

- Remotely Operated Underwater Vehicle (ROV) deployed from the same survey platform used during hydroacoustic surveys.
- VideoRay Pro3 GTO used to investigate a subset of targets identified through interpretation of side scan sonar data from the project area.
- ■Video feed viewed in real time and recorded to DVR for review and analysis.



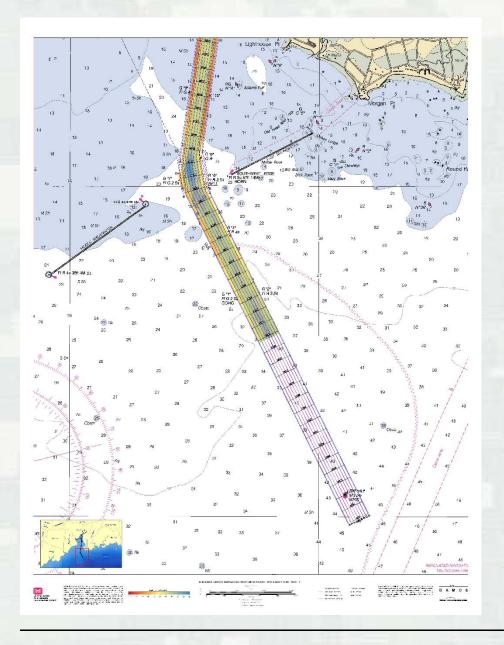




Survey Plan

- •Side scan sonar survey lines laid out parallel to the channel boundary using a line spacing of 100 feet.
- → 22 lines totaling 68.8 survey miles
- All lines run at a speed of 4kts in alternating directions to minimize nonrecording time

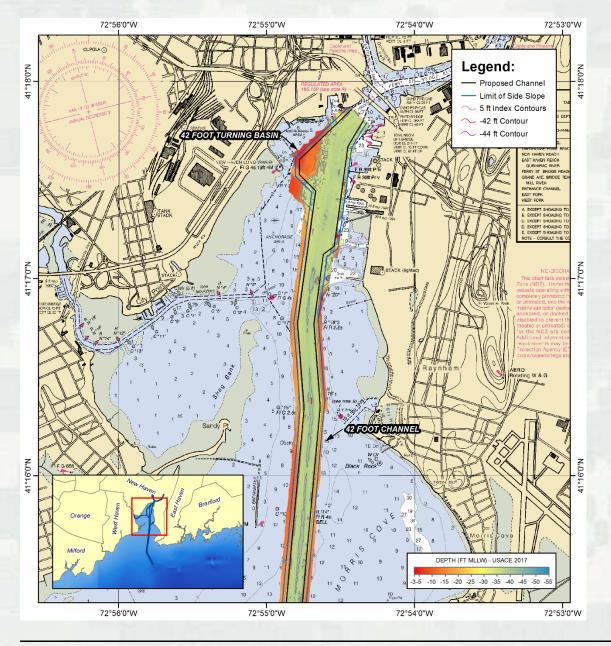




Survey Plan

- •Side scan sonar survey lines laid out parallel to the channel boundary using a line spacing of 100 feet.
- → 22 lines totaling 68.8 survey miles
- All lines run at a speed of 4kts in alternating directions to minimize nonrecording time

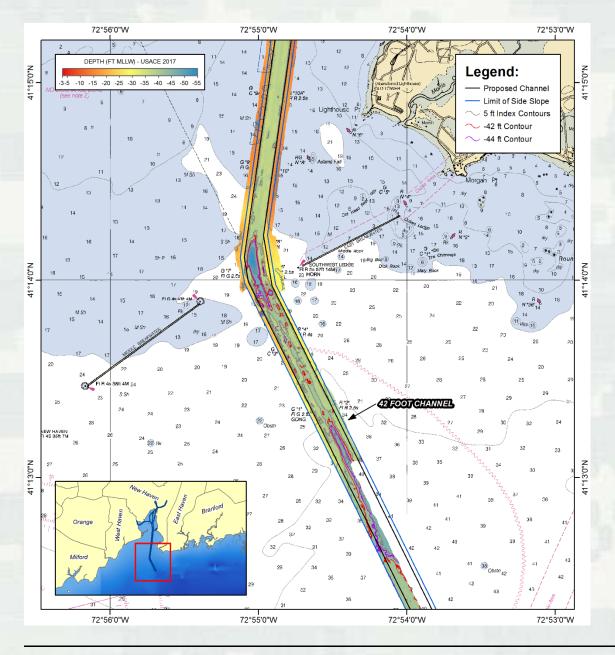




Inner Harbor Bathymetry

- 200kHz bathy data processed using Hypack- Hysweep Editor
- 3x3 averaged matrix consisting of 1,048,576 processed points exported to ArcGIS for further analysis and for map creation.
- •Achieved full coverage of the proposed project area with exception of the eastern half of entrance channel between G1/R2 and NH sea buoy.

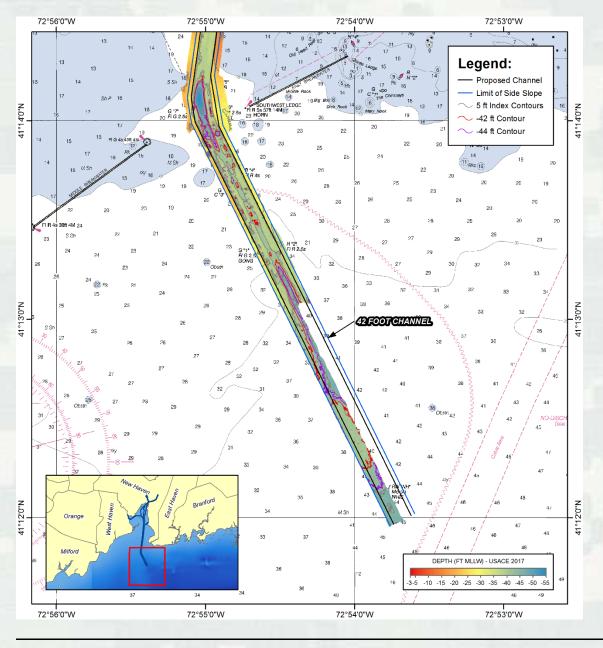




Outer Harbor Bathymetry

- 200kHz bathy data processed using Hypack- Hysweep Editor
- 3x3 averaged matrix consisting of 1,048,576 processed points exported to ArcGIS for further analysis and for map creation.
- Achieved full coverage of the proposed project area with exception of the eastern half of entrance channel between G1/R2 and NH sea buoy.

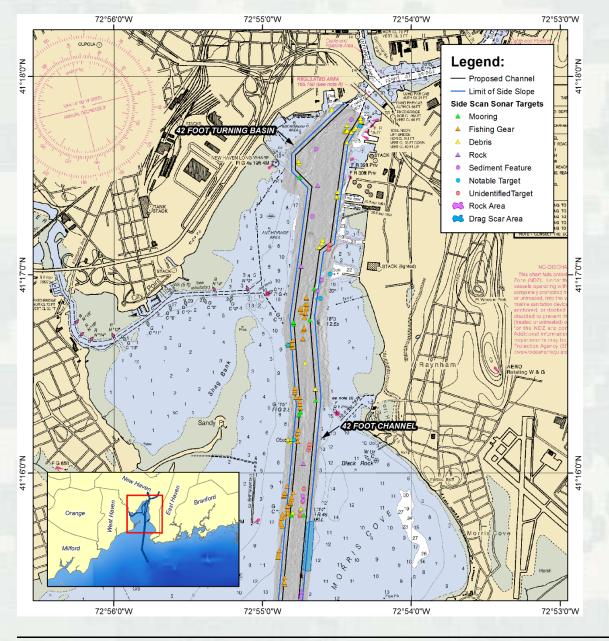




Outer Harbor Bathymetry

- 200kHz bathy data processed using Hypack- Hysweep Editor
- 3x3 averaged matrix consisting of 1,048,576 processed points exported to ArcGIS for further analysis and for map creation.
- Achieved full coverage of the proposed project area with exception of the eastern half of entrance channel between G1/R2 and NH sea buoy.

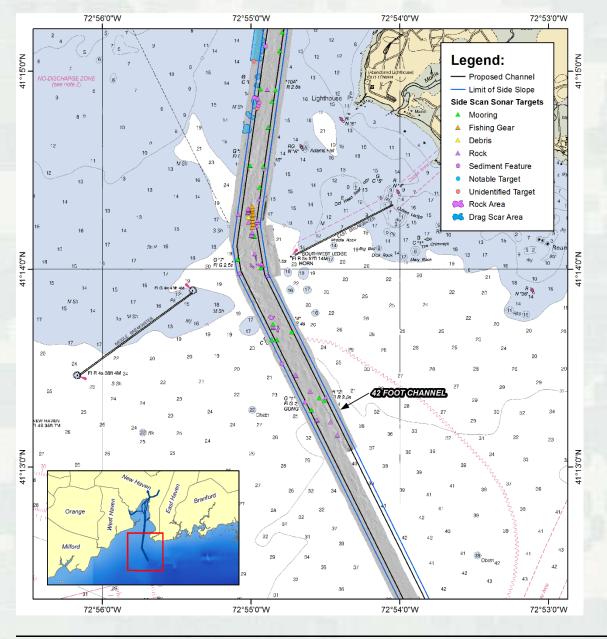




Side Scan Interpretation

- 400kHz side scan sonar data processed using Chesapeake SonarWiz software.
- Side scan mosaic created and exported to ArcGIS for map creation
- Side scan waterfall from each survey line reviewed and used to identify targets of interest.
- 242 Targets Total
- 80 Fishing gear
- 46 Rock or rock areas
- 38 Mooring related features
- 31 Debris
- 15 Isolated sediment features
- 15 Unidentifiable targets***
- 8 Areas with drag scars
- 1 Containment Boom
- 1 Pipeline
- 1 Sewer outfall





Side Scan Interpretation

- 400kHz side scan sonar data processed using Chesapeake SonarWiz software.
- Side scan mosaic created and exported to ArcGIS for map creation
- Side scan waterfall from each survey line reviewed and used to identify targets of interest.
- 242 Targets Total
- 80 Fishing gear
- 46 Rock or rock areas
- 38 Mooring related features
- 31 Debris
- 15 Isolated sediment features
- 15 Unidentifiable targets***
- 8 Areas with drag scars
- 1 Containment Boom
- 1 Pipeline
- 1 Sewer outfall



Known Targets



Outer Harbor:

Target NHH013


Classification: Mooring

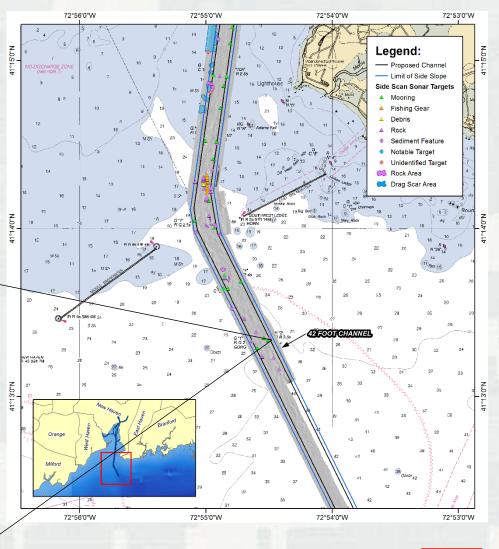
■ Lat 41.222242 Lon -72.9084532

Length: 5.7 ft Width: 6.2 ft

Description:

Mooring for R2. Line visible. Match with location on NAV chart. Possible derelict mooring to NW.







Outer Harbor:

Target NHH0090

Classification: Drag scars

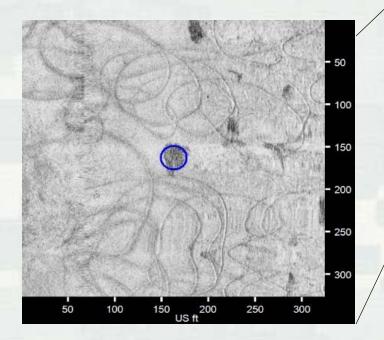
■ Lat 41.252210 Lon -72.915926

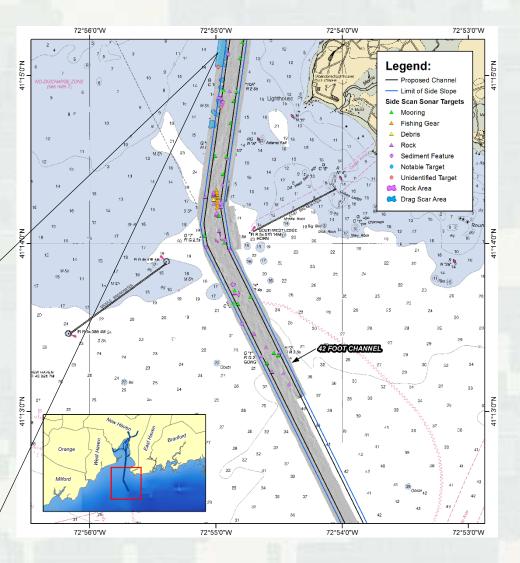
■ Length: 1040.7 ft Width: 329.8 ft

Description:

Area of drag scars and disturbed sediment

along western side of channel.







Target NHH0201


Classification: Sewer Outfall

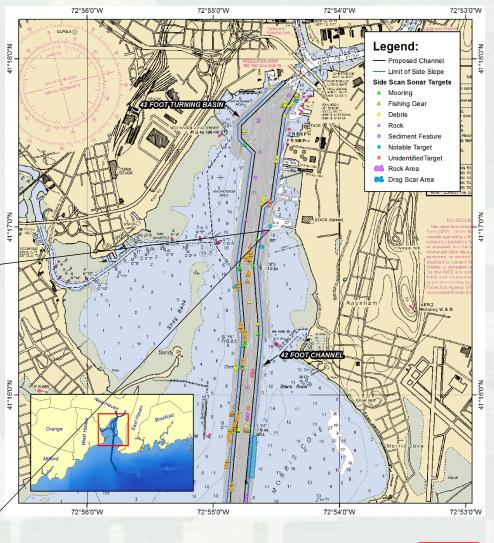
Lat 41.281354 Lon -72.910219

Length: 737.6 ft Width: 76.5 ft

Description:

Sediment feature corresponding to sewer outfall on nav chart.







Investigated Targets



Target NHH0178


■ Classification: Fishing gear

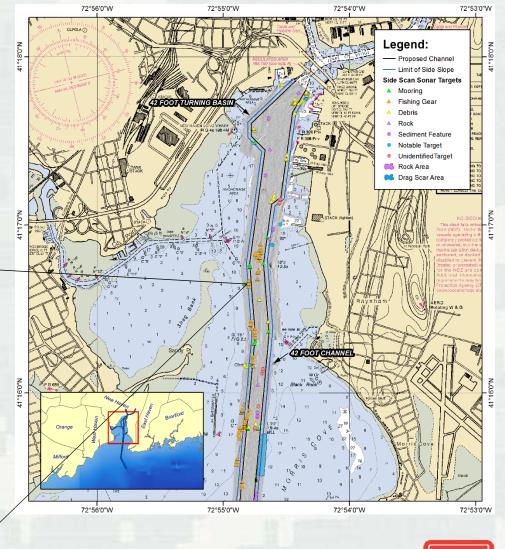
Lat 41.277485 Lon -72.913345

Length: 3.5 ft Width: 2.9 ft

Description:

String of rectangular targets adjacent to channel. Line visible. Likely derelict fishing gear.







Target NHH0178


Classification: Fishing gear

Lat 41.277485 Lon -72.913345

Length: 3.5 ft Width: 2.9 ft

Description:

String of rectangular targets adjacent to channel. Line visible. Likely derelict fishing gear.





Target NHH0203

Classification: Area of coarse material

■ Lat 41.281970 Lon -72.910550

• Length: 53.1 ft Width: 15.3 ft

Description:

Large gravel/shell reef adjacent to edge of channel.





Legend:

Limit of Side Slope

Side Scan Sonar Targets

Target NHH0203

Classification: Area of coarse material

Lat 41.281970 Lon -72.910550

• Length: 53.1 ft Width: 15.3 ft

Description:

Large gravel/shell reef adjacent to edge of channel.





Target NHH0242

■ Classification: Debris, piling


Lat 41.297225 Lon -72.908892

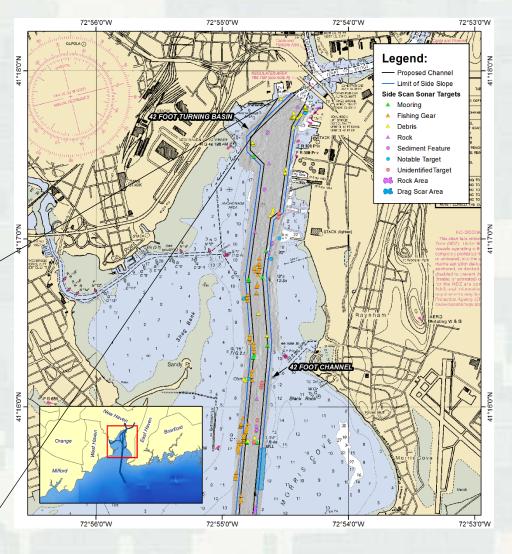
• Length: 26.8 ft Width: 1.3 ft

Description:

Linear target on seafloor in vicinity of pier.

Likely piling.







Target NHH0242

■ Classification: Debris, piling


Lat 41.297225 Lon -72.908892


• Length: 26.8 ft Width: 1.3 ft

Description:

Linear target on seafloor in vicinity of pier.

Likely piling.







Target NHH0176

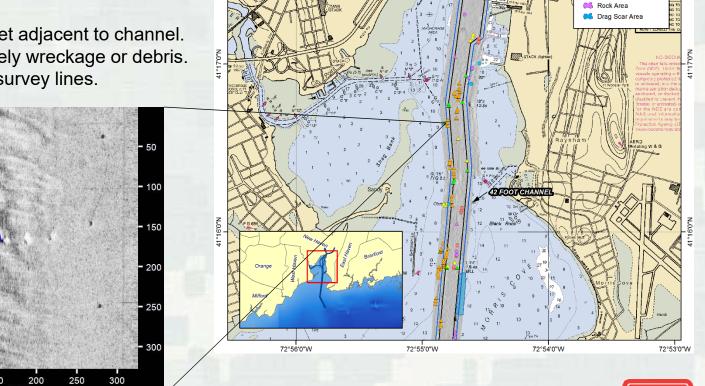
Classification: Debris, possible shipwreck

■ Lat 41.277411 Lon -72.913807

Length: 129.0 ft Width: 19.8 ft

Description:

Large irregular target adjacent to channel. Partially buried. Likely wreckage or debris. Visible on multiple survey lines.





Legend:

Limit of Side Slope

Side Scan Sonar Targets Fishing Gear

Target NHH0176


Classification: Debris, possible wreck


■ Lat 41.277411 Lon -72.913807

Length: 129.0 ft Width: 19.8 ft

Description:

Large irregular target adjacent to channel. Partially buried. Likely wreckage or debris. Visible on multiple survey lines.







Thanks!

